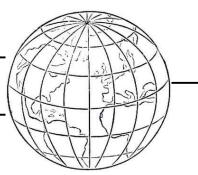
N	\sim	m		•
1 1	u		Ē	•

South American Map Questions

Use a map of South America to answer the questions.

- 1. What nation is south of Suriname?
- 2. Which South American country has the greatest land area?
- **3.** What three South American countries lie on the equator?
- **4.** What four South American countries lie on the Tropic of Capricorn?

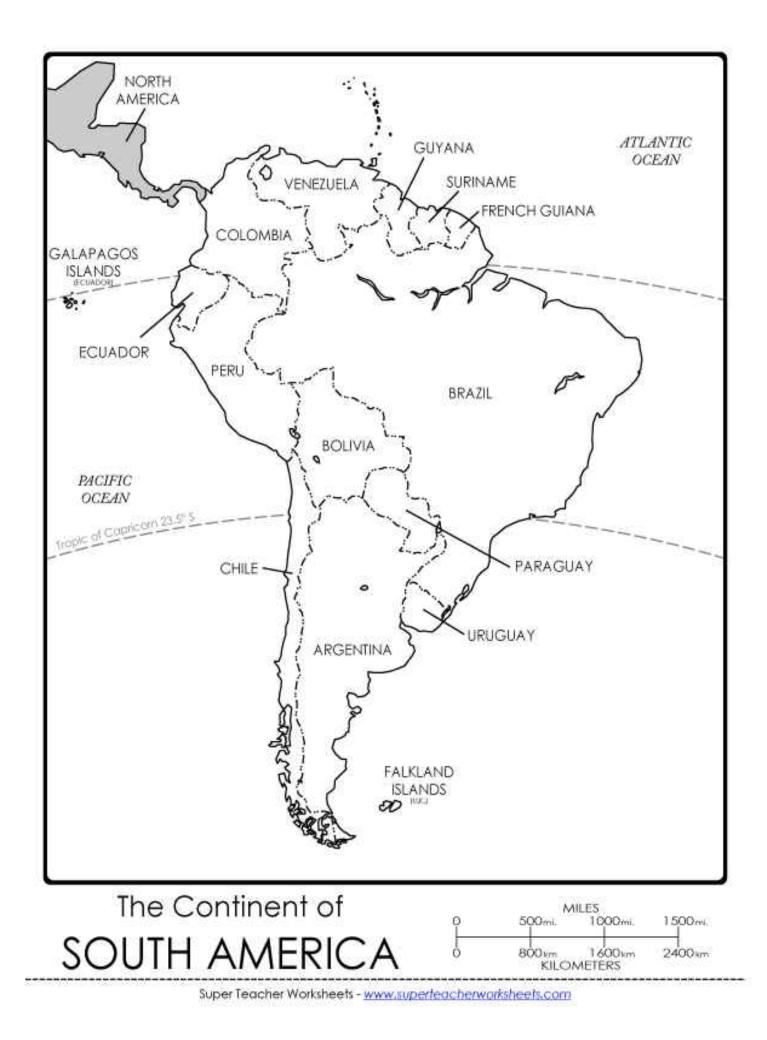
- 5. Which two South American countries do not border an ocean?
- 6. To which country do the Galapagos Islands belong?
- 7. To which country do the Falkland Islands belong?
- 8. If you were to drive from Chile to Ecuador, which country would you probably have cross?



	1.	
)	2.	
ie	3.	
	4.	
lo not	5.	
ands	6.	
ds	7.	
dor, ve cross?	8.	

Super Teacher Worksheets - www.superteacherworksheets.com

9.	How far are the Galapagos Islands from the coast of Ecuador?					
	a. about 700 miles b. about 1,700 miles c. about 2,000 miles d. about 7,000 miles					
10.	If you wanted to drive from Uruguay to Peru, in which direction would you travel?					
	a. Northb. Northwestc. Southeastd. Northeast					
11.	Which has a warmer climate: the Falkland islands or the Galapagos Islands? Explain.					
12.	How is Chile's southern coastline different from it's northern coastline?					
13.	If you wanted to sail a boat from South America across the ocean to Africa, would you probably leave from Peru or Brazil? Explain.					
14.	How do you think Ecuador got its name?					
	Super Teacher Worksheets - www.superteacherworksheets.com					

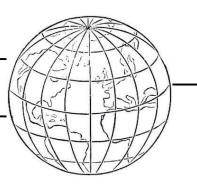


ANSWER KEY

South American Map Questions

Use a map of South America to answer the questions.

What nation is south of Suriname? 1. 1. **Brazil** 2. Which South American country has the greatest land area? 2. Brazil 3. What three South American countries lie Brazil 3. on the equator? Colombia Ecuador What four South American countries lie 4. 4. Chile on the Tropic of Capricorn? **Argentina** Paraguay Brazil Which two South American countries do not 5. 5. Bolivia border an ocean? Paraguay To which country do the Galapagos Islands 6. belong? 6. Ecuador 7. To which country do the Falkland Islands belong? 7. United Kingdom (U.K.) 8. If you were to drive from Chile to Ecuador, which country would you probably have cross? 8. Peru



Super Teacher Worksheets - www.superteacherworksheets.com

- - - -

9.	How far are the Galapagos Islands from the coast of Ecuador? a
	a. about 700 milesc. about 2,000 milesb. about 1,700 milesd. about 7,000 miles
10.	If you wanted to drive from Uruguay to Peru, in which direction would you travel? b a. North b. Northwest d. Northeast
11.	Which has a warmer climate: the Falkland islands or the Galapagos Islands? Explain. The Galapagos Islands are warmer because they are closer to the equator. The Falklands are colder because they are near the Antarctic.
12.	How is Chile's southern coastline different from it's northern coastline? Chile's southern coastline has many small bays and islands. Its northern coastline is smoother and does not have many islands.
13.	If you wanted to sail a boat from South America across the ocean to Africa, would you probably leave from Peru or Brazil? Explain. You would leave from Brazil because Africa is across the Atlantic Ocean.
14.	How do you think Ecuador got its name? Ecuador is the Spanish word for equator.
	Super Teacher Worksheets – www.superteacherworksheets.com